

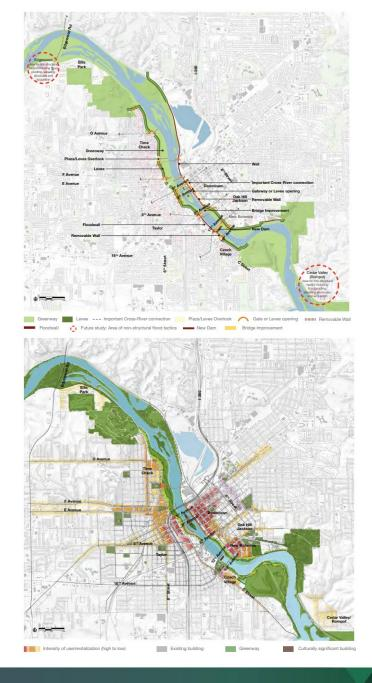
Greenway Parks Plan Update Development Committee February 28, 2024

Background

• Recreation area created on the West side by the Flood Control System



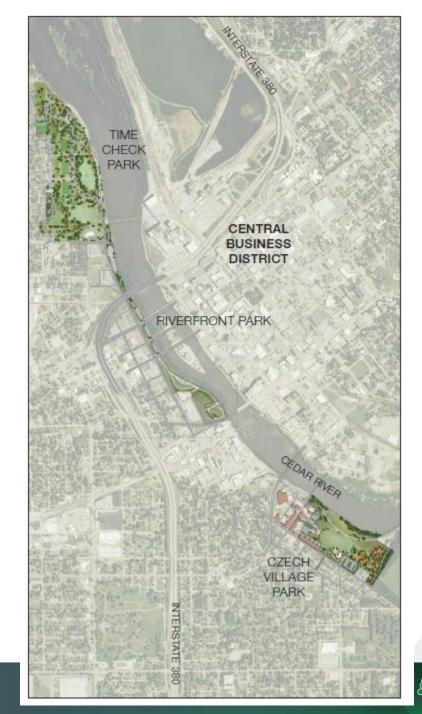
River Corridor Redevelopment Plan (2008-2009)





Background

- Cedar Rapids Greenway Parks Plan (2014)
 - Over 300 participants from the general public
 - Outreach with a variety of user groups
- Over 100 acres of park/recreation area



Greenway Plan Update

- Joint project led by Parks and Recreation and Community Development
- City awarded contract to Michael Van Valkenburgh Associates Inc. (MVVA)
 - With subcontractors:
 - Anderson Bogert (local civil engineering)
 - Seelman Landscape Architecture (local landscape architect)
 - Limnotech (environmental and water resources engineering)
 - Landwise (economic advisor)



Project Timeline







Key Themes Preliminary Community Engagement

- Natural features, prairie, trees, shade, gardens, wildlife
- Connect to river, water activities
- Trails
- Public Art
- Dog Park
- Events (concerts/music, group fitness, festivals, etc.)
- Relaxation, play, solitude


















Community Engagement Draft Concepts

- Steering Committee
- Neighborhood Associations
- Open House
 - Held Thursday, February 22 at NewBo City Market
- Online "Survey"
 - Interactive review of concepts and opportunity to provide feedback
 - Open through Wednesday, March 6



Online "Survey"





3/8/2024

Next Steps

- Engagement on Greenway Park Concepts
- Final Greenway Parks Plan
 - Introduction and project background
 - Park concepts and renderings
 - Economic impact analysis
 - Funding opportunities
- City Council Plan Adoption

February 2024 March – April 2024

Anticipated April 2024

Presented by:

Haley Sevening

Planner h.sevening@cedar-rapids.org 319-286-5115

